

## CITY OF OWOSSO PLANNING COMMISSION Regular Meeting

Tuesday, May 26, 2020 at 6:30 p.m.

#### VIRTUAL MEETING

Zoom Planning Commission meeting on May 26 @ 6:25 PM. Join Zoom Meeting

https://us02web.zoom.us/j/85144441893?pwd=OU9Ba2JSeHF3eWV5cjEyRThqdGRqdz09

Meeting ID: 851 4444 1893

Password: 031767
One tap mobile

+13017158592,,85144441893#,,1#,031767# US (Germantown)

+13126266799,,85144441893#,,1#,031767# US (Chicago)

#### Dial by your location

+1 301 715 8592 US (Germantown)

+1 312 626 6799 US (Chicago)

+1 646 558 8656 US (New York)

+1 253 215 8782 US (Tacoma)

+1 346 248 7799 US (Houston)

+1 669 900 9128 US (San Jose)

Meeting ID: 851 4444 1893

Password: 031767

#### **AGENDA**

CALL TO ORDER
PLEDGE OF ALLEGIANCE
ROLL CALL
APPROVAL OF AGENDA – May 26, 2020
APPROVAL OF MINUTES – February 24, 2020
PUBLIC HEARING:

1. N. Washington Street Rezoning Request

OLD BUSINESS:
NEW BUSINESS:
OTHER BOARD BUSINESS
PUBLIC COMMENTS AND COMMUNICATIONS:
ADJOURNMENT

Next regular meeting will be on Monday, June 22, 2020

The City of Owosso will provide necessary reasonable auxiliary aids and services, such as signers for the hearing impaired and recordings of printed materials being considered at the meeting, to individuals with disabilities at the meeting/hearing upon seventy-two (72) hours notice to the City of Owosso. Individuals with disabilities requiring auxiliary aids or services should contact the City of Owosso by writing or calling the following: Amy Kirkland, City Clerk, 301 W. Main St, Owosso, MI 48867 (989) 725-0500. The City of Owosso website is: <a href="https://www.ci.owosso.mi.us">www.ci.owosso.mi.us</a>

#### MINUTES

#### REGULAR MEETING OF THE OWOSSO PLANNING COMMISSION COUNCIL CHAMBERS. CITY HALL

Monday, February 24, 2020 - 6:30 P.M.

Chairman Wascher called the meeting to order at 6:30 p.m. **CALL TO ORDER:** 

PLEDGE OF ALLEGIANCE: Recited

**ROLL CALL:** Tanya Buckelew

**MEMBERS PRESENT:** Chairman Wascher, Vice-Chair Livingston, Secretary Fear,

Commissioners Jenkins, Law, Robertson and Taylor

Commissioner Yerian **MEMBERS ABSENT:** 

OTHERS PRESENT: Justin Sprague, CIB Planning, Gary Burke and Phil Hathaway, Friends of

the Shiawassee River, Carrie Hoag, Owner of Trebor Industries

#### APPROVAL OF AGENDA:

MOTION BY COMMISSIONER LAW, SUPPORTED BY VICE-CHAIR LIVINGSTON TO APPROVE THE AGENDA FOR February 24, 2020.

YEAS ALL. MOTION CARRIED.

#### **APPROVAL OF MINUTES:**

MOTION BY VICE-CHAIR LIVINGSTON, SUPPORTED BY SECRETARY FEAR TO APPROVE THE **MINUTES FOR THE January 27, 2020 MEETING.** 

YEAS ALL. MOTION CARRIED.

#### **PUBLIC HEARINGS:**

425 and 429 Hamblin - Rezoning Request .7 acres at 425 and 429 Hamblin from R-2, Two-Family Residential to I-1, Light Industrial - Owner Carrie Hoag, Trebor Industries

The two properties requested to be rezoned would be combined into one single parcel with a parcel located at 434 E. Howard Street where the principal light industrial business is located. The parcel identification numbers are as follows; 050-430-000-003-00, 050-430-000-002-00, 050-680-004-006-00.

#### **Justin Sprague CIB Planners had the following findings:**

1. Consistency with the goals, policies, and future land use map of the City of Owosso Master Plan. If conditions upon which the master plan was developed (such as market factors, demographics, infrastructure, traffic and environmental issues) have changed significantly since the master plan was adopted, as determined by the city, the planning commission and council shall consider the consistency with recent development trends in the area.

Finding – While the predominant land use to the east and south of the subject parcels remain residential, there are commercial uses nearby as well as industrial uses immediately adjacent to the north of these parcels. The applicant has indicated that they will not be expanding the industrial operations on this site and would be utilizing the site for additional storage purposes, specifically a storage shed already on site. It is our belief that this rezoning would not significantly impact the neighborhood, nor be in conflict with the overall goals of the Master Plan, nor impact the intent of the Zoning Ordinance.

- 2. Compatibility of the site's physical, geological, hydrological, and other environmental features with the host of uses permitted in the proposed zoning district.
  - Finding This site would be compatible with the host of uses permitted under the I-1 Zoning Classification.
- 3. Evidence the applicant cannot receive a reasonable return on investment through developing the property with at least one (1) use permitted under the current zoning.
  - Finding To our knowledge, no evidence exists showing that the applicant could not receive a reasonable return on investment through developing the property as residential. In this case, the applicant would prefer to utilize the properties as a means to provide additional storage in association with the existing business already in the I-1 district.
- 4. The compatibility of all the potential uses allowed in the proposed zoning district with surrounding uses and zoning in terms of land suitability, impacts on the environment, density, nature of use, traffic impacts, aesthetics, infrastructure and potential influence on property values.
  - Finding Based on information from the applicant, we do not believe that there would be significant impact on surrounding property values if the properties are utilized in the way the applicant has stated. That is not to say that there couldn't be a significant impact in the future if these properties were ever developed for a higher intensity use beyond storage for the existing business. The Planning Commission will have to discuss the possibility of future development that would not be consistent with the surrounding land uses.
- 5. The capacity of the city's infrastructure and services sufficient to accommodate the uses permitted in the requested district without compromising the "health, safety, and welfare."
  - Finding There should be no issues with existing infrastructure being able to accommodate and service this site.
- 6. The apparent demand for the types of uses permitted in the requested zoning district in relation to the amount of land currently zoned and available to accommodate the demand.
  - Finding We do not see an overwhelming demand for this use in relation to the amount of land already zoned I-1. This is not a situation of a new business looking to rezone property as an ideal site for their business. This is a case where a property owner currently owns all the parcels and would like to combine them to serve the business without a split-zone situation on their property.
- 7. The request has not previously been submitted within the past one (1) year, unless conditions have changed, or new information has been provided.
  - Finding This application has not been previously before the City.

#### Based upon the above comments, CIB Planning recommends approval of the rezoning request for 425 and 429 Hamblin based on the following items:

- 1. That the request is not in overwhelming conflict with the Master Plan or the Zoning Ordinance;
- 2. The site is compatible with uses in the proposed I-1 Zoning District;
- 3. The applicant is not rezoning to increase the return on investment of the property;
- 4. That the Planning Commission understands that the proposed use may not be incompatible with surrounding land uses, but other uses in the I-1 district may be:
- 5. Infrastructure to the site is appropriate for the proposed use;
- 6. That the existing property owner owns all applicable parcels and would like to combine them into one contiguously zoned lot; and
- 7. The request has not been previously submitted to the City for consideration.

#### Residents that spoke during the Public Hearing:

- 1. Robert Shepard of 418 Hamblin called in to the Building Department that he is against the rezoning. If the lots were ever filled in, it would cause water issues as there is always standing water. Trebor is a mess and needs a fence around all of it.
- 2. Brian Heath of 426 Hamblin does not want to see the bins piled up from his front yard
- 3. Darlene Shepard of 418 Hamblin stated if the lots were used for additional storage, it would mean more of a vision block. Also related to the flooding issue.
- 4. Darlene Heath of 426 Hamblin does not want to see more of a storage mess
- 5. Cassondra Boulis of 423 Hamblin is concerned with flooding issues and does not want to see more bins

Owner of Trebor Industries, Carrie Hoag, explained her reasoning for the rezoning request. She stated her business lot is about 4' higher than the 2 lots and has no intentions of developing them. Once she removes the house on 425 Hamblin, she just wants to be able to keep the storage shed sitting on that lot. Ms. Hoag presented pictures to the board of her property and neighboring properties. These pictures will be given to the Code Enforcement Department.

Commissioner Robertson asked Ms. Hoag why she bought these lots. Ms. Hoag replied she bought on the city auction in order to clean up the neighborhood and the drug house.

Public Hearing closed

#### Further discussion regarding:

A recommendation to Council to not allow storage on these 2 lots, shed only Special use to keep the shed as opposed to rezoning Combination of the lots but keep the split zoning, would allow her to keep the shed

MOTION BY VICE-CHAIR LIVINGSTON SUPPORTED BY COMMISSIONER LAW TO NOT APPROVE THE REZONING REQUEST DUE TO CONCERNS OF EXTENDING LIGHT INDUSTRIAL INTO A **RESIDENTIAL AREA - SPOT ZONING.** 

AS AN ALTERNATIVE THE PLANNING COMMISSION IS RECOMMENDING THE FOLLOWING TO THE CITY COUNCIL:

- 1. RECOMMENDS THE COMBINING OF THE LOTS WITH THE SPLIT ZONING.
- 2. ONLY THE SHED WOULD BE ALLOWED TO REMAIN ON THE VACANT LOT.
- NO INDUSTRIAL STORAGE WOULD BE ALLOWED ON THE VACANT LOTS AS THEY WILL REMAIN ZONED AS RESIDENTIAL.

RCV ALL YEAS MOTION CARRIED

**OLD BUSINESS: NONE** 

**NEW BUSINESS: NONE** 

#### **PUBLIC COMMENTS AND COMMUNICATIONS:**

- 1. Gary Burke and Phil Hathaway of Friends of the Shiawassee River discussed working on more trails and improve access to the downtown area from the river. Mr. Hathaway stated he would like to see the Planning Commission explore the idea of the city being a river town.
- 2. 2019 Planning Commission Annual Report per 125.319 (2) of the Michigan Planning Enabling Act 33 of 2008

MOTION BY VICE-CHAIR LIVINGSTON, SUPPORTED BY SECRETARY FEAR TO ACCEPT THE 2019 PLANNING COMMISSION ANNUAL REPORT AND RECOMMEND SENDING TO COUNCIL.

YEAS ALL. MOTION CARRIED

#### **ADJOURNMENT**

MOTION BY COMMISSIONER TAYLOR, SUPPORTED BY COMMISSIONER ROBERTSON TO ADJOURN AT 7:35 P.M. UNTIL THE NEXT MEETING ON March 23, 2020.

YEAS ALL, MOTION CARRIED.

Janae L. Fear, Secretary

### OFFICIAL NOTICE OF PROPOSED REZONING VIRTUAL MEETING

City of Owosso is inviting you to a scheduled Zoom Planning Commission meeting on May 26 @ 6:25 PM. Join Zoom Meeting

https://us02web.zoom.us/j/85144441893?pwd=OU9Ba2JSeHF3eWV5cjEvRThqdGRqdz09

Meeting ID: 851 4444 1893 Password: 031767

One tap mobile

+13017158592,,85144441893#,,1#,031767# US (Germantown)

+13126266799,,85144441893#,,1#,031767# US (Chicago)

Dial by your location

+1 301 715 8592 US (Germantown)

+1 312 626 6799 US (Chicago)

+1 646 558 8656 US (New York)

+1 253 215 8782 US (Tacoma)

+1 346 248 7799 US (Houston)

+1 669 900 9128 US (San Jose)

Meeting ID: 851 4444 1893

Password: 031767

A Public Hearing will be held on a proposal to rezone the property described below. The proposed rezoning would allow for for the creation of a new neighborhood with traditional Owosso characteristics: pedestrian access, housing for arrange of families, green spaces and a playground.

APPLICANT: #PUD 2020-01 Thomas Cook

Anna Owens

Bailey Park Homes, L3C

815 Lakeside Owosso MI, 48867

PROPERTY ADDRESS: N. Washington Street

SW Corner of Washington and Wesley Streets

PROPOSED REZONING: FROM: RM-1 Multiple-Family Residential District-Low Rise

TO: RM-1 Multiple-Family Residential District-Low Rise with Planned

Unit Development (PUD) Overlay

PROPERTY DESCRIPTION: Parcel number: 050-535-000-001-00

Legal/Tax Description: COM 358' N & 33' W OF INTER S LN SEC 12 & C/L N WASH ST TH W 231' N 6' W 133.7' N 279' E 364.21' S 284' TO

POB PART OF SE 1/4 SE 1/4 SEC 12T7N R2E

LOT SIZE: 2.373 acres Frontage: 364.21 feet Depth: 284.90 feet

**MEETING INFORMATION:** Owosso City Planning Commission regular meeting on Tuesday, May 26,

2020. This is a Virtual Meeting.

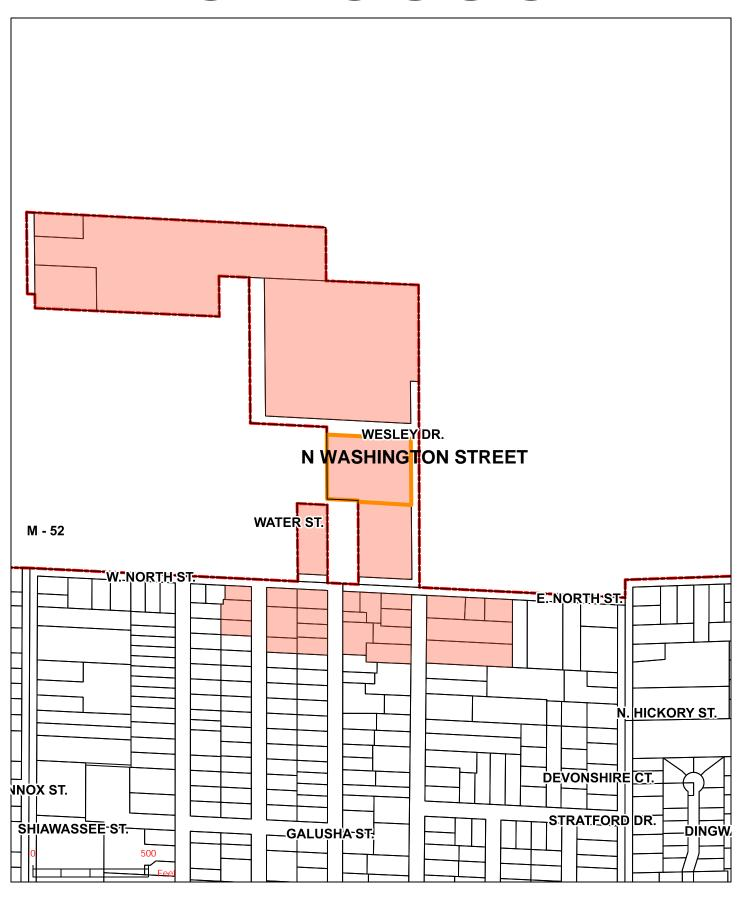
WRITTEN COMMENTS: Written comments may be submitted to the building department office at

city hall or by email to <a href="mailto:building@ci.owosso.mi.us">building@ci.owosso.mi.us</a> any time prior to the meeting. Further information on this case is on file in the Building

Department for your review.

The City of Owosso will provide necessary reasonable auxiliary aids and services, such as signers for the hearing impaired and audio tapes of printed materials being considered at the meeting, to individuals with disabilities at the meeting/hearing upon seventy-two (72) hours notice to the City of Owosso. Individuals with disabilities requiring auxiliary aids or services should contact the City of Owosso by writing or calling the following: Amy Kirkland, City Clerk, 301 W. Main St, Owosso, MI 48867 (989) 725-0500. Website address is www.ci.owosso.mi.us.

# **OWOSSO**



#### APPLICATION FOR REZONING CITY OF OWOSSO

301 W. Main Street, Owosso, Michigan 48867, TX 989-725-0540, FX 989-723-8854

#### Note to Applicants:

- 1. In order that this application may be processed, the applicant must completely fill in the application and make a non-refundable payment of <a href="https://doi.org/10.1001/jheart-new-th-new-th-10.1001/jheart-new-th-1
- 2. The applicant or his/her representative must be present at the Planning Commission and City Council public hearings for action to the taken on this request.

#### TO THE OWOSSO CITY COUNCIL:

I, (we), the undersigned, do hereby respectfully make application and petition the City Council to amend the Zoning Ordinance and change the Zoning Map as hereinafter requested.

	and and and analysis and animg map as	, noromatter requested,
1.	PROPERTY TO BE REZONED: Street Ad	dressSW corner of Washington and Wesley
	Description: (lot, block or metes and bounds	see attached
	Frontage in Feet 364.21 D	epth in Feet
2.	PROPERTY OWNERSHIP: (Name, Address Jerry S Voight, Trustee; 25 Outerbridge Cir.	
3.	ZONING REQUEST Current Zoning Proposed Use of the Property residential ne	Requested Zoning
the p Owo The ped	ublic health, safety, peace, morals, comfort, consso: e rezoning will allow for the creation of a new neilestrian access, housing for a range of families,	
know (Sign	above information has been submitted in support	t of the rezoning and is accurate and truthful to the best of our  815 Lakeside, Owosso, MI 48867  (Address) 989-277-3953
	nature of Co-Applicant)	(Phone)
FOR Case	Legal Representative Owner Option to Purchase  OFFICIAL USE ONLY #	Planning Commission Hearing Date 5/26/3036
Date	ipt # 508268 Filed 4-15-2020	Action Taken City Council Hearing Date
Desc	ription Checked	Action Taken

Jerry Voight Carolyn Voight 25 Outerbridge Circle Hilton Head SC 29926

March 12, 2020

To Whom It May Concern:

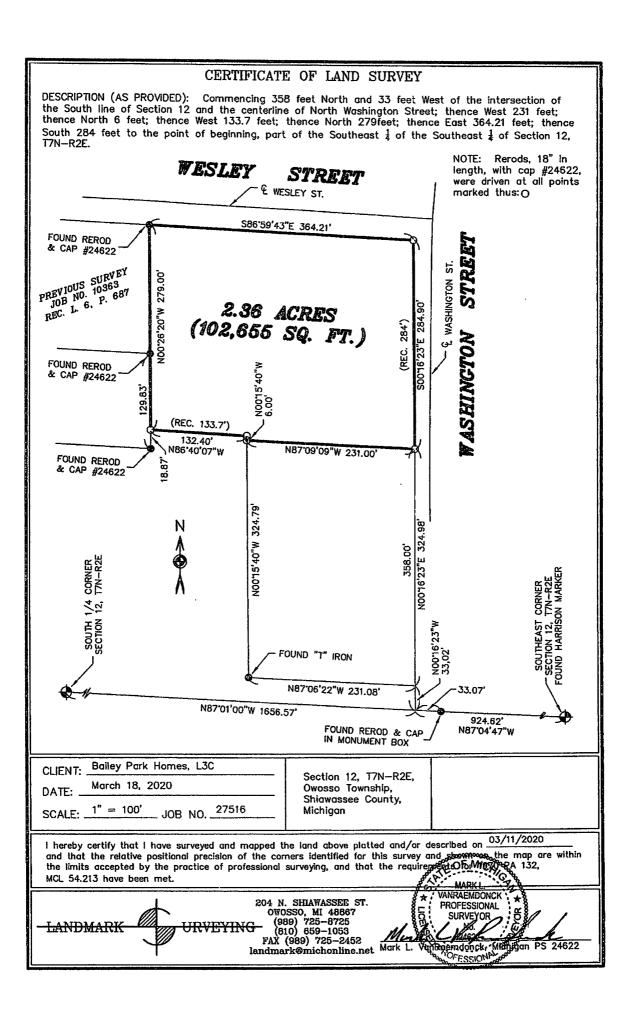
We have been working with Thomas Cook and Anna Owens and their company Bailey Park Homes L3C, to develop our vacant property on North Washington Street in the City of Owosso (Parcel 050-535-000-001-00), listed owner Jerry S. Voight, Trustee.

We grant permission for them to proceed with rezoning the property and seeking appropriate approvals from the City of Owosso. We support their development proposal. We also anticipate donating the property to a local land bank to facilitate the development of the property.

Thank you.

Jerry Voight

Carolyn & Vac 20 Carol Voight



## Washington Park Smart Homes Development Development Program

The proposed development is the creation of a new neighborhood with traditional Owosso characteristics: housing for a range of families, pedestrian accessibility, green spaces, and recreation opportunities for children. Using innovative design and construction techniques, the project would provide attainable market rate homeownership opportunities at a lower price than other new construction homes in the area, while preserving Owosso's neighborhood qualities.

Located on the north side of one of the community's established residential areas, Washington Park would provide ready access for residents to downtown Owosso. The sense of neighborhood would be enhanced by front porches and an orientation of the homes to a common walkway and courtyard. Sidewalks and a pedestrian-aware design would help strengthen relationships in the new neighborhood and connect it to existing ones.

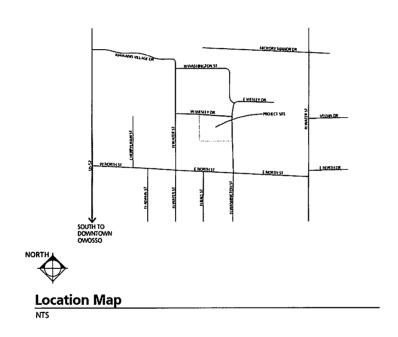
Initial consultation has been held with the Owosso Public Schools and the City of Owosso to facilitate Safe Routes to Schools programs and infrastructure to complement the project. The proximity of two preschool programs, along with an onsite community playground, will also make Washington Park a supportive residential development for families with young children.

Washington Park has been designed with sustainability as a guiding principle. The purposeful, compact placement of the residential units on the site provides a more efficient use of the land compared to traditional single-family developments, while maintaining the character of the surrounding neighborhoods. Being planned as a cohesive residential development allows for responsible onsite stormwater management. The offsite construction of the residential units in a controlled environment helps to eliminate waste from the building process and reduce costs, which in turn allows for the incorporation of energy efficient features and durable building materials. The integrated pedestrian elements support non-motorized transportation, reducing the number of vehicular trip necessary, a benefit to both health and the environment. Moreover, the overall site design fosters a strong sense of community, building upon what makes Owosso such a great place to call home.

Date Issued: April 9, 2020

Issued For: Re-zoning Submission

Owosso, MI 48867



#### **SHEET INDEX**

	Cover Sheet
C1.01	Boundary Survey
C2.01	Existing Conditions Plan
C3.01	Proposed Site Plan
C4.01	Proposed Utilities Plan
C5.01	Proposed Color Rendering
C5.02	Proposed Character Images

#### Landscape Architect / Engineer

B R (1)
Beckett&Raeder
Landscape Architecture
Planning Engineering and
Engineering and

Bockett & Rander, Inc. 515 Weel Wellen, Suite 101 Ann Arbor, MI 48103 736663-2622 ph 736641-6759 to

#### Surveyor



CERTIFICATE OF LAND SURVEY	
DESCRIPTION (AS PROVIDED): Commencing 338 leat North and 33 feet it the South line of Section 12 and the contentine of North Resolution Stret hissons lineth 6 Fest: thereo Result 132.7 feet; thereo Result 7.27 feet; the South 224 feet is the point of beginning, part of the Southeast 2 of the TNH-RZL.	Southeast & of Section 12,
VESLEY STREET	NOTE: Rerode, 13" in langth, with pap \$24622, usrs driven at all points worked thus: O
PARTOTE MANY	1. 1
FOUND RETROOT	
2.38 ACRES (102.656 SQ. FT.)	ON STREET
100 101 10 10 10 10 10 10 10 10 10 10 10	ASHINGTON.
TOURD REPORT TO THE WOULD BE CON EXCENSED TO	=
N A STATE OF THE S	ALTERNA CONTROL OF THE PROPERTY OF THE PROPERT
FEAG REACO & CAP M MONAMONT BOX -	M6704'47'8
CUENT: Belley Park Hornes, LSC DATE: Morch 18, 2020 SCALD: 1" = 100" JOB NO. 27516 SCALD: L1" = 100" JOB NO. 27516	
I having earthy that I have surroyal and mapped the land above plotted ord/or and that the raselin positional practice of the convex identified for this curvey. The firstless completely the practice of professional curveying, and that the reserve ICC, 54,213 have been met.	03/1/2023
LANDMARK URIVEYING TO THE PARTY OF THE PARTY	

B R © Beckett&Raeder Elenderaye Architecture Planning & Engineering

> Bockett & Rooder, Inc. 535 West William, Sude 101 June July, NA 6813 734 663-2423 ph 734 663-6750 %

Washington Park Smart Homes Development Owosso, M

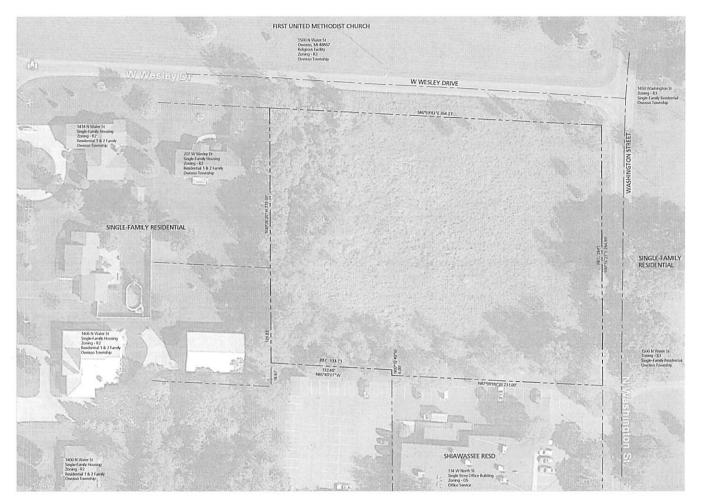
Boundary Survey

Den	b-od for	
94,00,000	Re-sorang Submission	
As Shown		

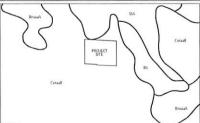




C1 01



SITE SOILS MAP



#### LEGAL DESCRIPTION

DESCRIPTION AS PROVICED: Commercing 358 feet North and 33 feet West of the intersection of the South line of Section 12 and the controller of North Washington Street, thence West 23.1 feet, thence North 6 feet, thence West 123.2 level; there North 278feet, thence Raid 36.2 1 feet, thence South 264 feet to the point of beginning, part of the Southeast § of the Southeast § of Section 12, 179/47.2.

#### ZONING CLASSIFICATION

Existing Zoning. RM1 Proposed Zoning: RM1 with PUD Overlay

#### FLOOD PLAIN

#### SITE SOILS INFORMATION

Shanuace County, Michigan Map Unit Harm Berdel Sam Brodel Sam Cruzall Concer Sam, Gene substratum, 0 to 1 percent skepes SAA Selfadys Raving sandy, 0.10 a percent skepes SAA Selfadys Raving sandy, 0.10 a percent skepes

- SITE ANALYSIS

  2. Jilly Area.

  A Modify spen field with light expetition senounding parts of the properly boundary.

  Size in But with a depression in the southwest conver within properly boundary.

  Size in But with a depression in the southwest convert within properly boundary.

  Adjusted properly boundary of the three constant of a size building named Shistoness ERD. Zend-of, or constant of a single story office building named Shistoness ERD. Zend-of, or constant of a single story office building named Shistoness ERD. Zend-of, or constant properly and properly and the west of the size constant of Single-Family residential housing, Zend-of, ERD and or Constant properly and a size of the size constant of Single-Family residential housing. Zend-of, ERD and or constant or the size constant of Single-Family residential housing.







B R ① Beckett&Raeder

734 661 2622 ph 734 661 6750 fs

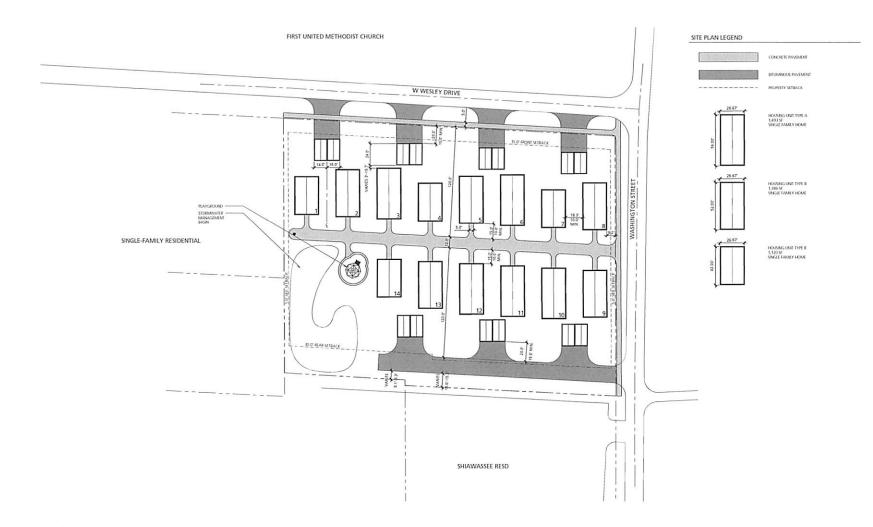
Washington Park Smart Homes Development Owosso, MI

Existing Conditions Plan

Dates	based for
04.09.2020	Re-zoning Submeelon
2:30(9)	
1 = 30	
10.00	
Drawn	K

C2.01

Approved CS



#### B R ① Beckett&Raeder

734 663 2622 ph 734 663 6759 %

Washington Park Smart Homes Development Owosso, MI

Proposed Site Plan

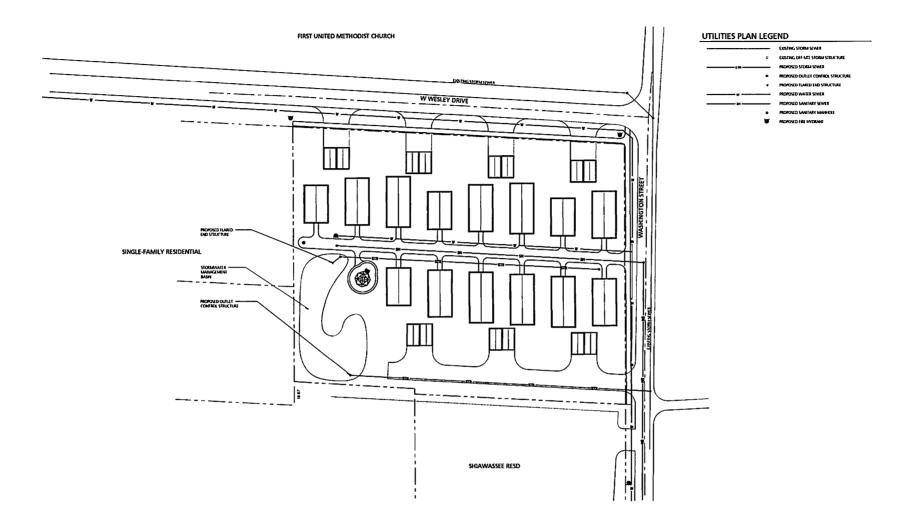
MARKET !	. 医手工机 以 医三亚基氏疗法
Dutes	based for
04.09.2020	Re-zoning Submission
_	
1" = 30"	
	NAME OF THE PARTY OF THE PARTY.
Drawn:	x
Ordet	CD

#### DEVELOPMENT REGULATIONS CHART

	Existing	Proposed	Regulatory
	RMI	8M1 with PUD Overlay	Section
Minimum Lot Size	10,000 sf 0.23 sc	102,655 sf (net) 2.36 ac	\$38-352(n)(f)
Maximum Density	102,655 sf/1,200 = 85.5 rooms 85.5 rooms/4 rooms (3 bed unit) = 21.39 dwelling units	56 rooms 14 three-bedroom dwelling units	\$38-357(e)(f)
Front Serback (feet)	30	15	\$38-351
Side Setback (feet)	20	5	438-351
Rear Setback (feet)	30	30	438-351
Minimum Floor Area Per Unit	800 of Three Bed Unit	800 of Two or Three Bed Unit	\$38-352(1)
Maximum Percent Lot Coverage	25	30	\$38-351
Minimum Spacing Between Dwellings	20	10	\$38-352(h)







B R ©
Beckett&Raeder

| Residuate Anthonorae
| Residuate Al Representation | Proposerting | Prop

Beckett & Rander, Inc. 535 Weel Walam, Suite 121 Ann Jegor, NA 66103 736 663 2632 ph 736 663 2632 ph

Washington Park Smart Homes Development Owoxo, M

Proposed Utilities Pla

Date	book for
MM MM	Re-account Substitution
1" = 30"	
Owtet 0	
Approved (	

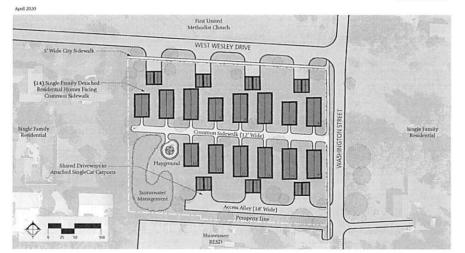




C4 N1

## Washington Park Smart Homes Development Ruley Park Homes Ovomo, Michigan

Beckett&Raeder



B R ① Beckett&Raeder

Landscape Architecture
Planning & Engineering

734 661 2622 ph 734 661 6759 fs

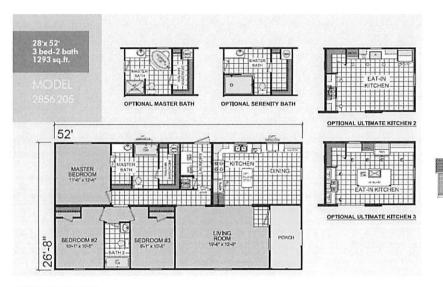
Washington Park Smart Homes Development Owosso, M

Proposed Color Rendering

C5.01



Beckett & Raeder, Inc. 523 West Wilson, Suite 101 Ann Arpor, Mr. 68103 7 34 663 2522 ph 7 34 663 8739 fs










Washington Park Smart Homes Development Owosso, MI

#### EXAMPLE FLOOR PLAN









Proposed Character Images







**EXAMPLE ELEVATIONS** 

As Show	n	
0.90	4.64	
Drawn	K	
Checked	œ	
Approved	CS	

202014

C5.02

EXAMPLE PERSPECTIVE IMAGE